# The Dawei Industrial Estate and Deep Sea Port:

- Enhancing Thailand's Competitiveness Through the Globe's New Hub of the 21st Century
- Leading changes in AEC

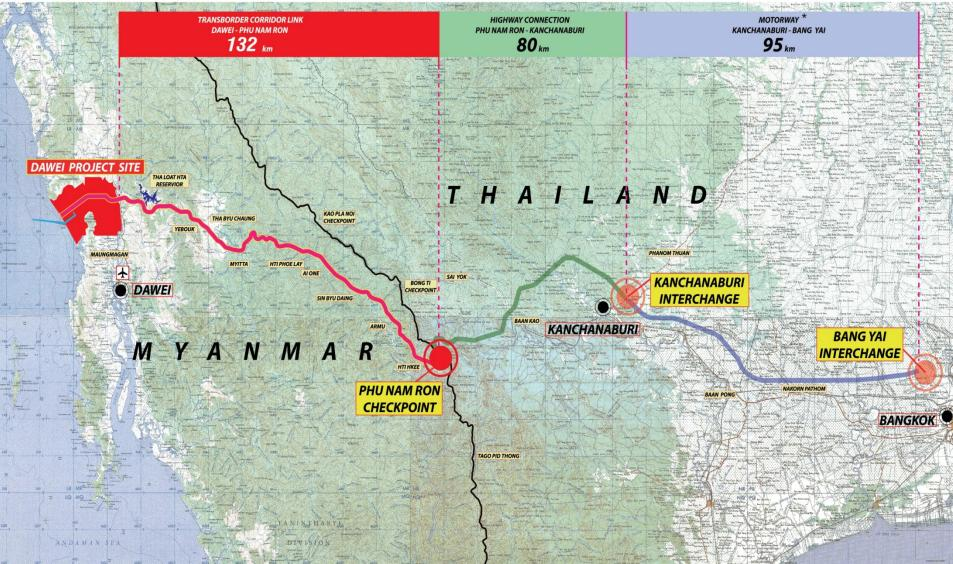




Road-Rail and Harbor Linkages

# How to get there

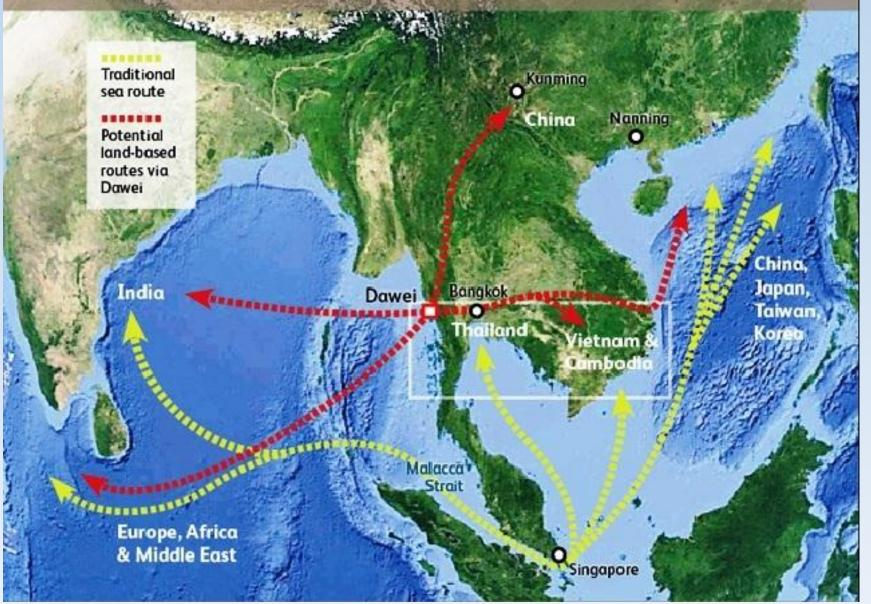
### PROJECT ZONING TRANSBORDER CORRIDOR LINK



NOTE . DETAILED DESIGN OF THE "KANCHANABURI - BANGYAI" MOTORWAY COMPLETED BY THE THAI DEPARTMENT OF HIGHWAYS, MINISTRY OF TRANSPORT.

#### A New Gateway for the East?

The Dawei deep-sea port is intended to become one end of a land bridge for freight, linking India, Africa and Europe with China and other East Asian nations and replacing the longer and often pirate-patrolled sea route through the Malacca Strait



## "An Industrial Project That Could Change Myanmar" The New York Times

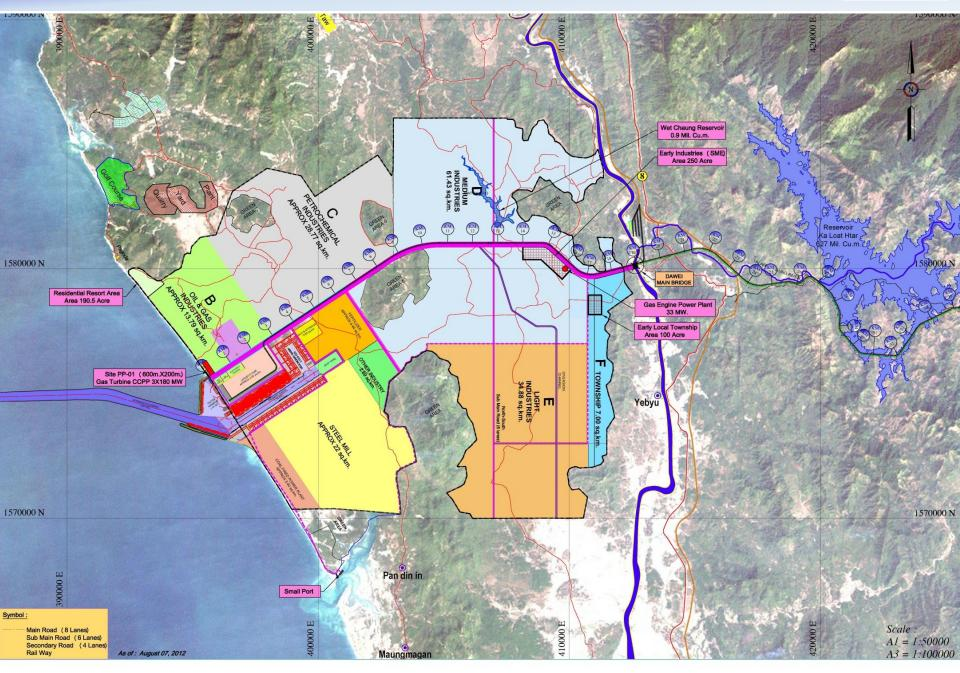
www.daweidevelopment.com

or the chin.

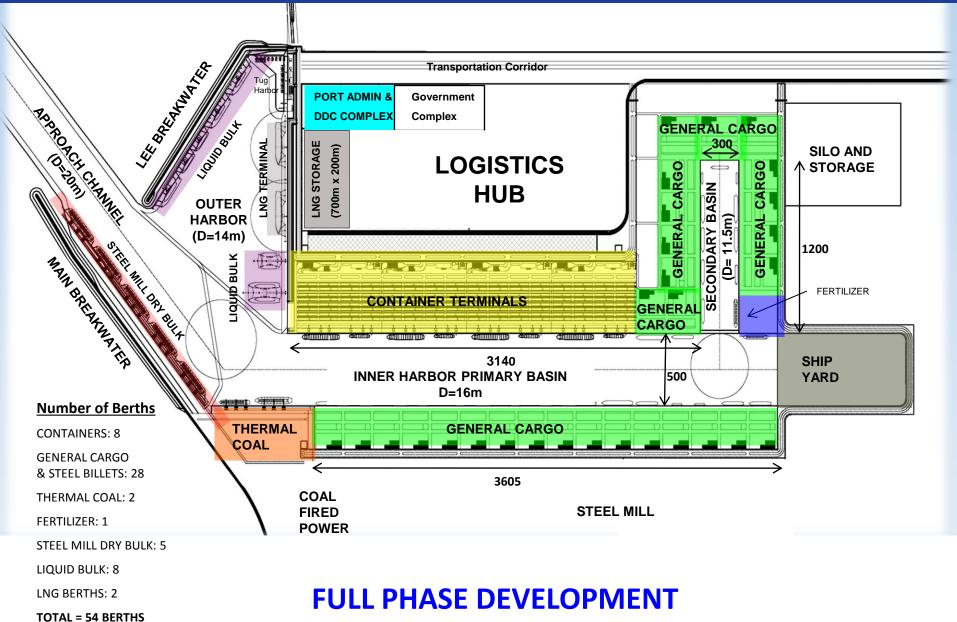
### **PROJECT LAYOUT**

### Project Area: 204.5 km<sup>2</sup>

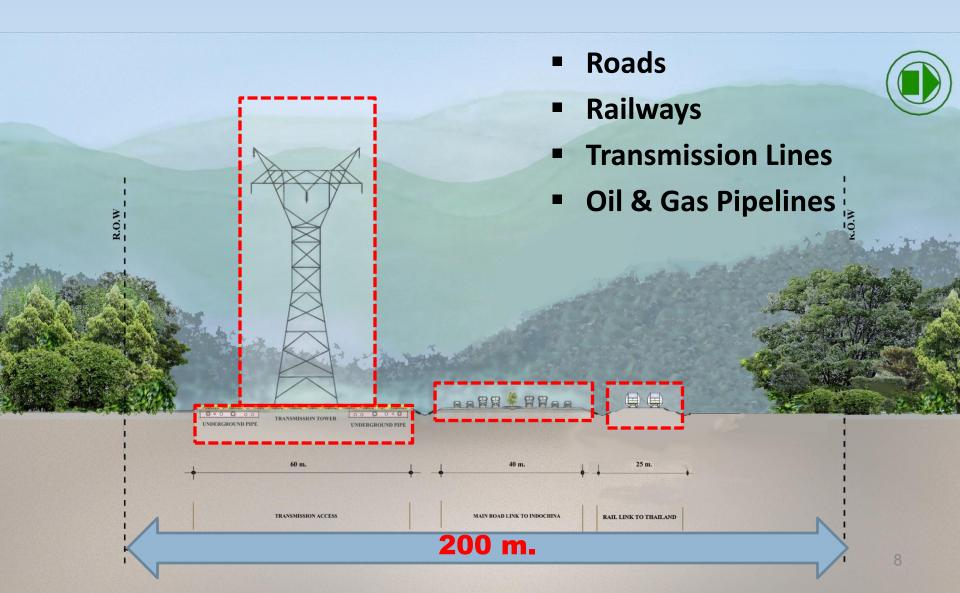




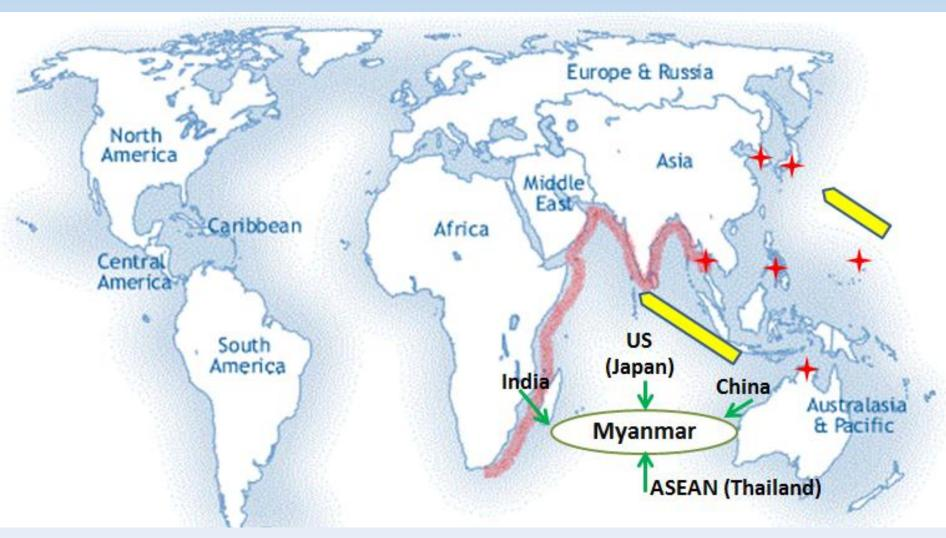
### **Dawei Deep Sea Port Project**

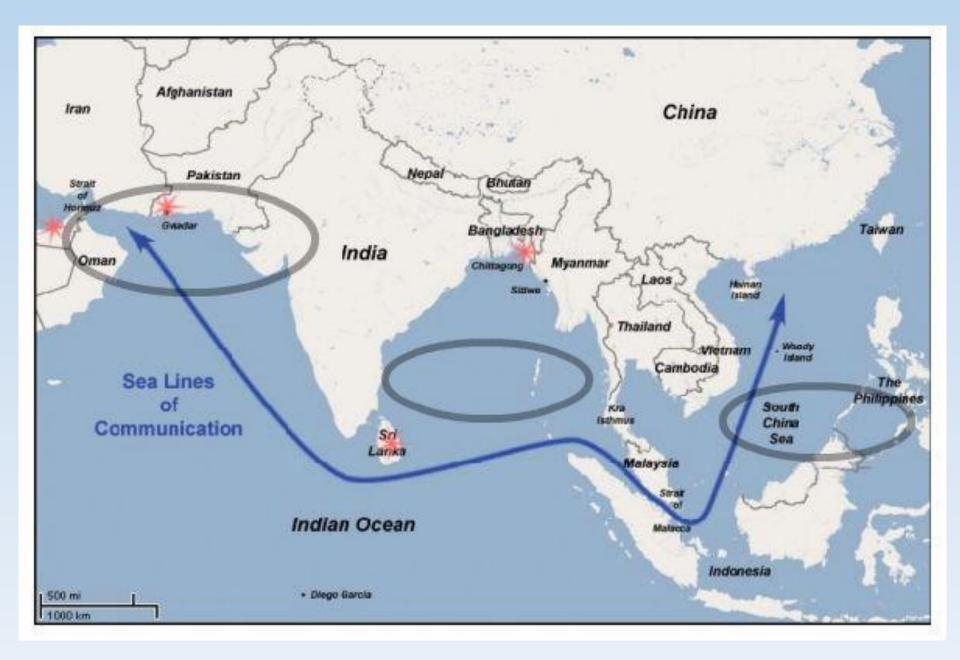


# **Corridor Link To Thailand**



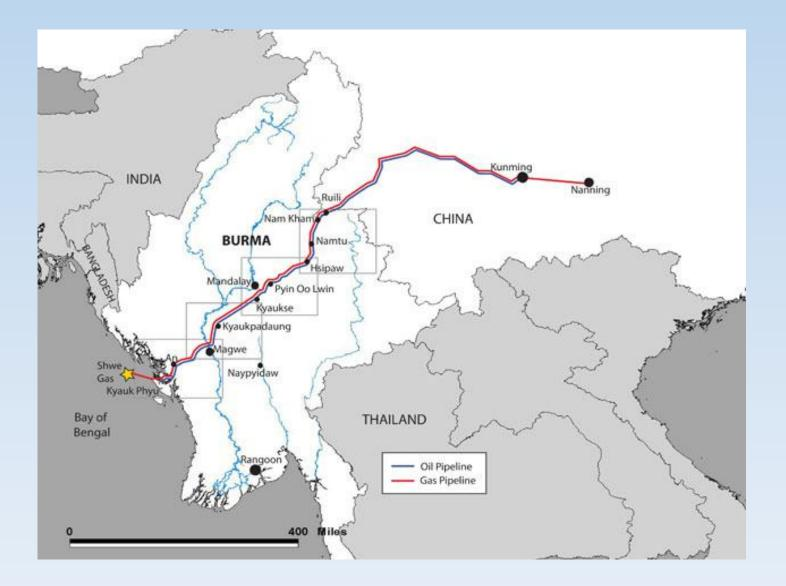
# **Indian Ocean : Dual Strategy**

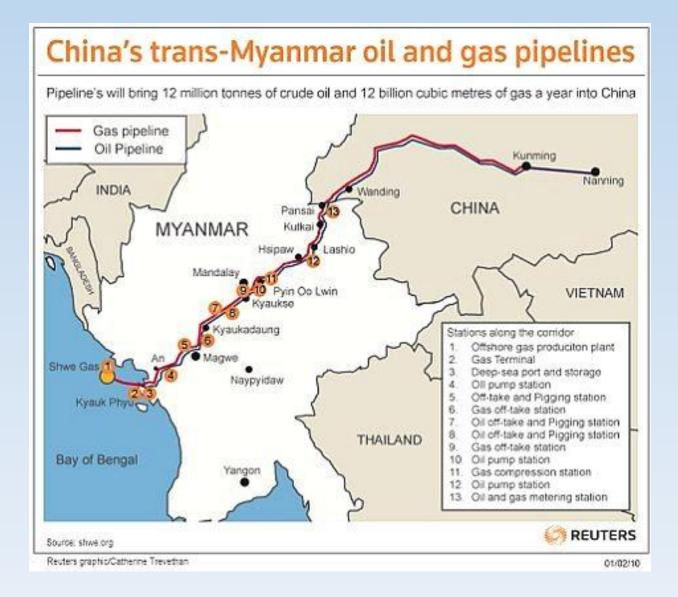




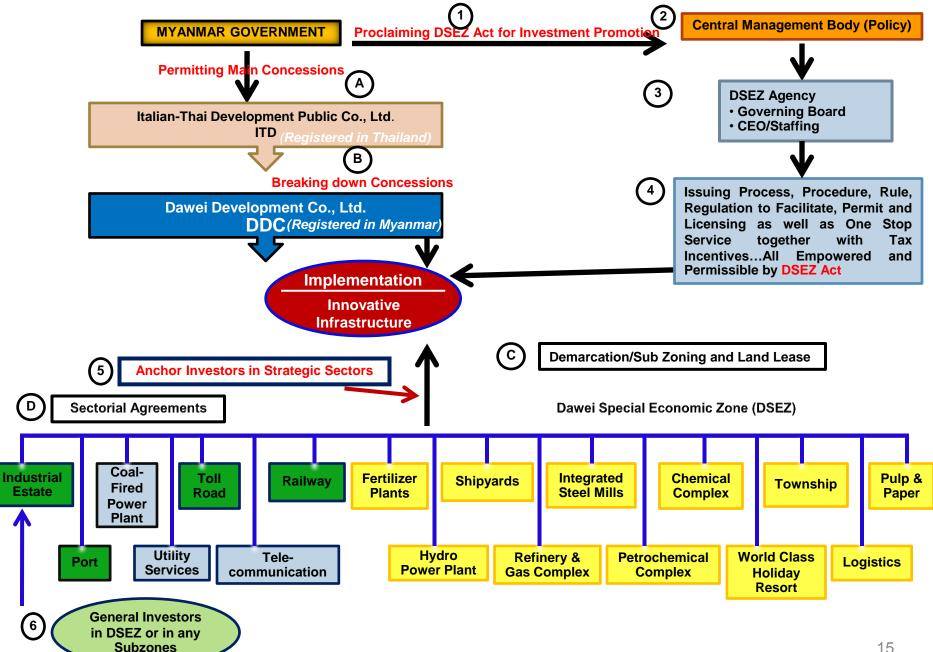




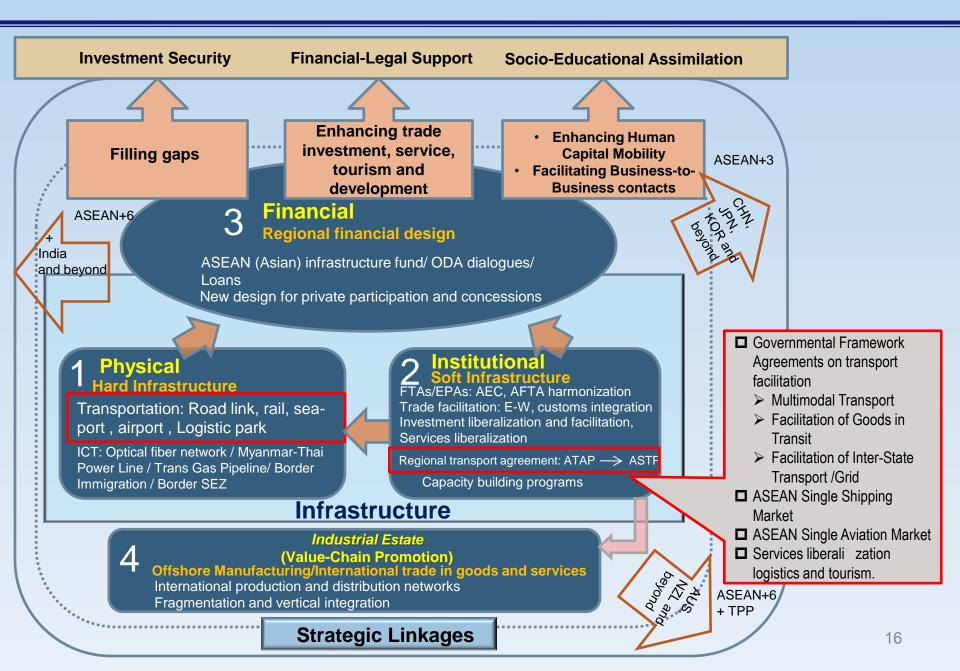




### **Strategic Framework for Dawei Project Implementation**



#### Dawei Building Bloc at Bilateral level (Myanmar-Thailand):Implementing Dawei Project





## Small Port to be completed by Early 2013



## **Dawei Relocation Plan**

### **M-Size Mock Up Relocation House**









## **Dawei Relocation Plan**

### **Relocation Area**









## **Road Link Survey and Clearing**



### DAWEI SITE VISIT BY MYANMAR PRESIDENT AND THAI PRIME MINISTER









# "An Industrial Project That Could Change Myanmar" The New Hork Times

# **Thank You**

www.daweidevelopment.com E-mail: ddc@itd.co.th Tel: +662 716 1591